Interactive Multimodal Systems in Cultural Heritage and Creative Industries

Nuno Correia



http://nova-lincs.di.fct.unl.pt

NOVA-LINCS | | Departamento de Informática Faculdade de Ciências e Tecnologia, Universidade Nova de Lisboa

Multimodal Systems

Part of NOVA-LINCS (NOVA Laboratory for Computer Science and Informatics) funded by FCT/MCTES
Hosted by the Computer Science Department, FCT NOVA

Research in Interactive Multimedia

Research methods and tools to deal with the different aspects of producing, describing, processing and presenting multimedia information



Media and Cultural Heritage

Multimodal and heterogeneous information Transform **data** into **knowledge**

Media **no longer opaque**: **understand** (big) data including text, image, audio, video, motion, geo-location, ...

Advanced processing tools


User centered design

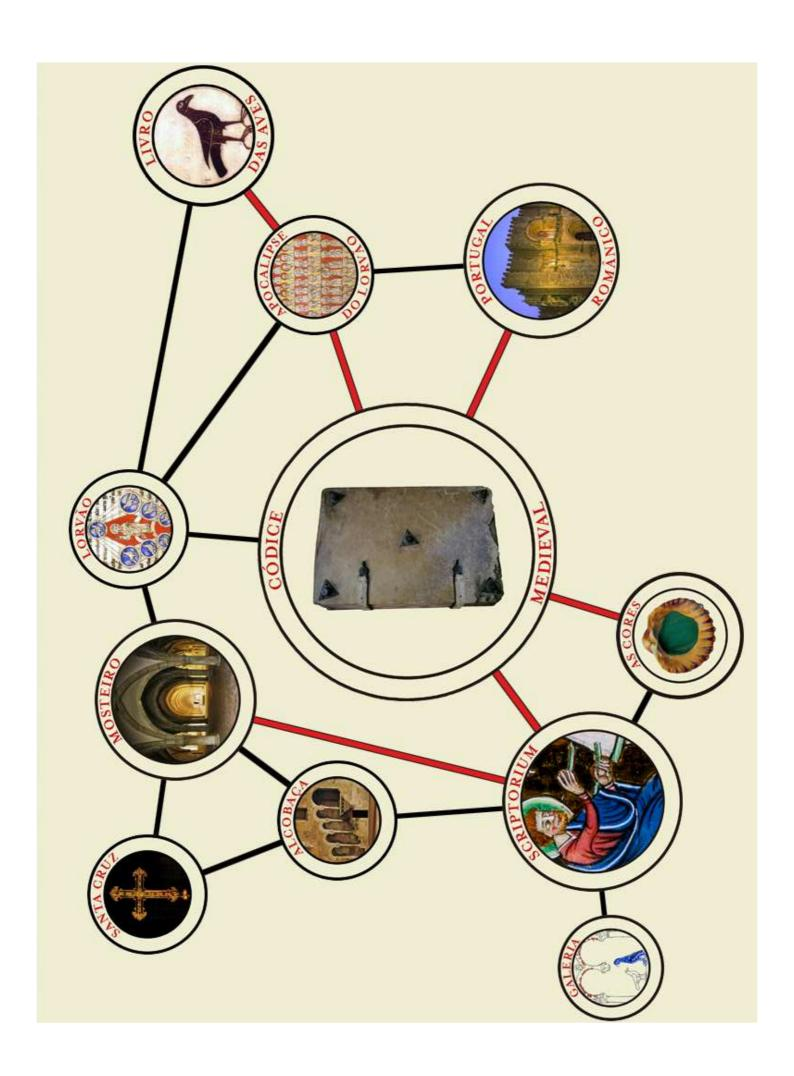
Open access




ArtTouch

Multitouch interface to explore an art exhibition, collect data and foster public participation (with Prof. Pedro Andrade) Berardo Museum – Joana Vasconcelos exhibition

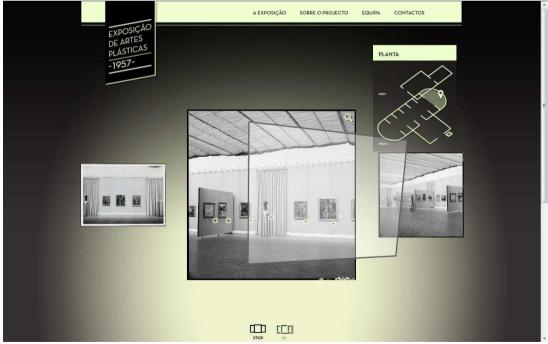




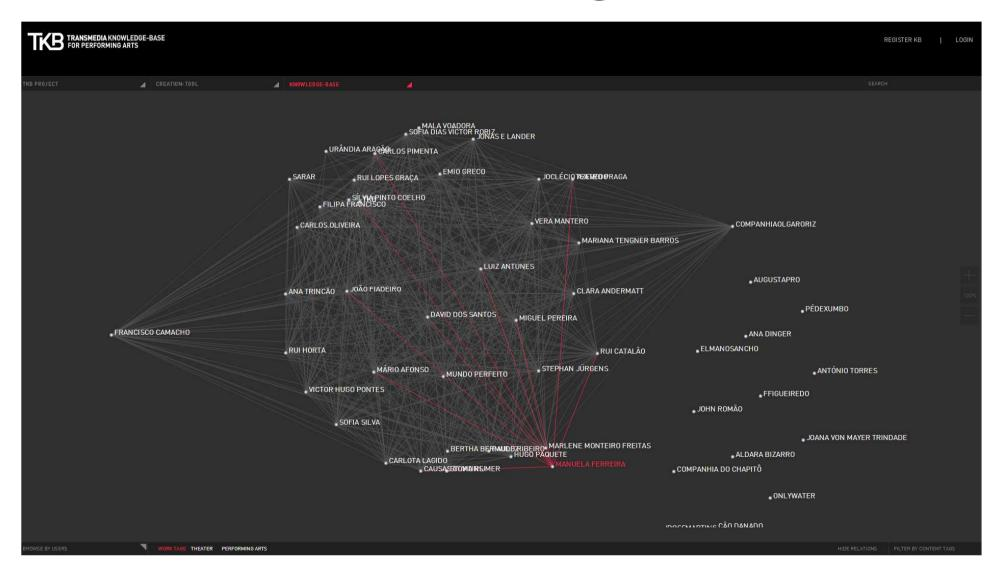
1957 Modern Art Exhibition



With Prof. Raquel Henriques da Silva, FCSH/UNL



Dance Knowledge Base



LX Conventos

FCT funded project on urban space With Instituto de História da Arte (FCSH/UNL) and Câmara Municipal de Lisboa



LX Conventos

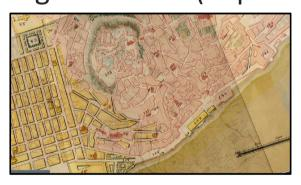
Web based platform for management and dissemination of all information captured and generated in the project Several types of content search Enables collaboration between researchers and stakeholders

Relevant for the general public



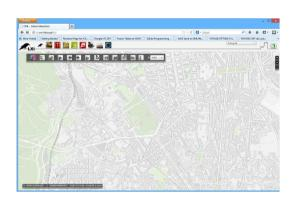
Resources

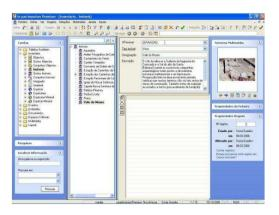
Historical cartography (1650-1950)
Photos (past and current)
Existing databases (In patrimonium and LXi)











Historical Cartography



Images



LX Conventos

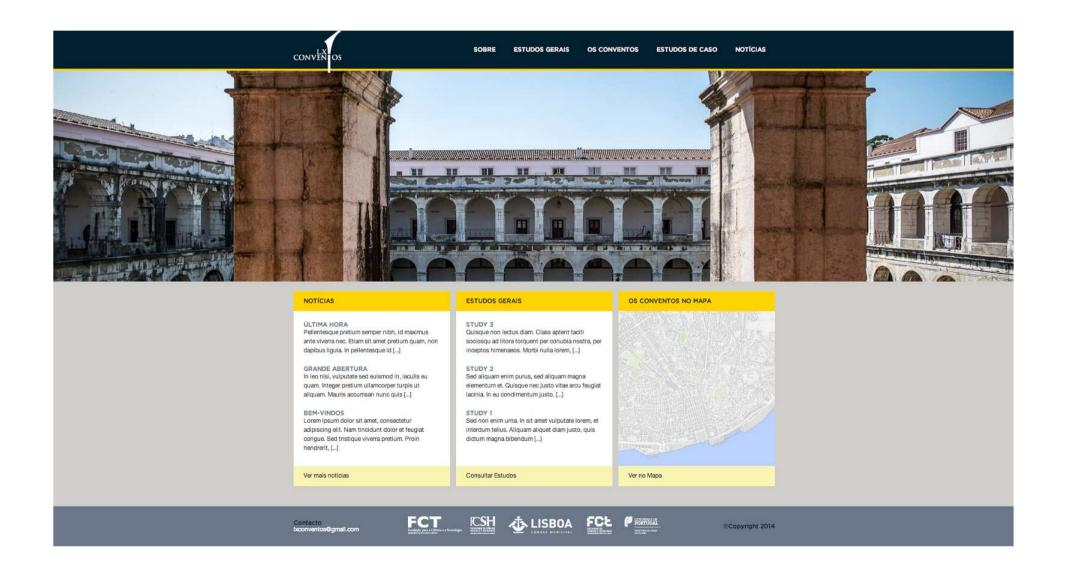
LxConventos Platform/Website: http://lxconventos.cm-lisboa.pt

Interactive Map

Evolapse - Image Matching Tool



Platform



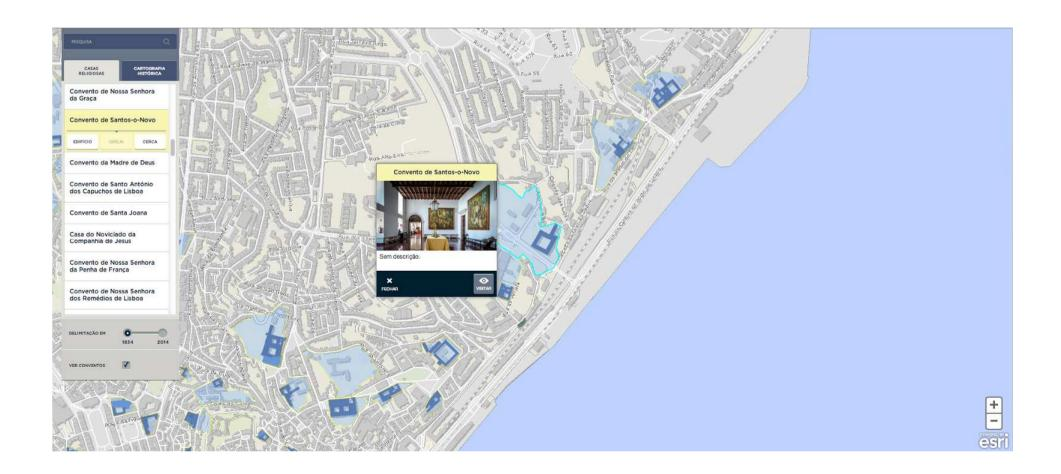
Platform

Cartography from 1650 over current map



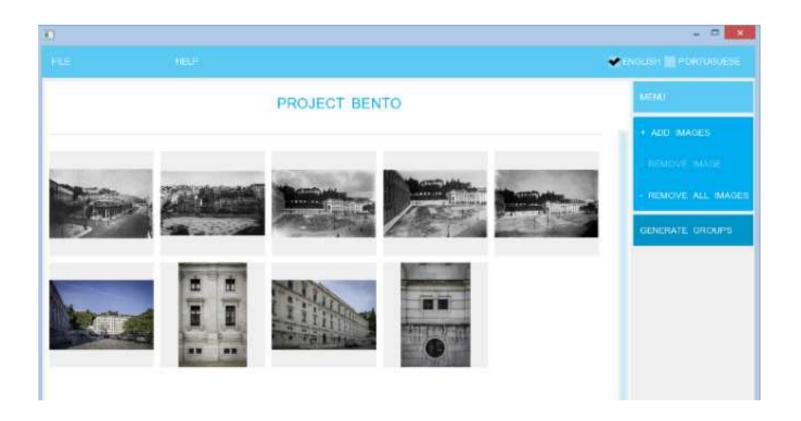
Platform

Religious houses




Evolapse

Establish and edit relations amog images of diferent periods Generate external representations (2D-3D, video) that can be used in other contexts such as websites



Evolapse

Results (1943 + 2013 images)



Multimodal Information Processing User Experience



